## ST MORRIS RESERVE -CONCEPT REPORT

Project St Morris Reserve

Ref No. 20.054

Client City of Norwood, Payneham & St Peters

Date 24.01.2023

Engineer Stantec / Cardno

Issue Concept

- 01 PROJECT INTRODUCTION
- 02 TRINITY VALLEY STORMWATER UPGRADES LOCATION MAP & STAGING
- 03 TRINITY VALLEY STORMWATER
  UPGRADES ROLE OF ST MORRIS
  RESERVE
- 04 EXISTING SITE
- 05 ROLE OF THE DETENTION BASIN
- 06 CONCEPT PLAN
- 07 TREES
- 08 CROSS SECTIONS
- 09 POSSIBLE IDEAS FOR THE RESERVE
- 10 VIEWS



# PROJECT INTRODUCTION

In March 2019, the Council resolved to invest \$38.4 million over 15-years to upgrade the City's stormwater drainage network to help reduce the impacts of flooding, protect residents, homes and properties, as well as the City's assets such as footpaths, kerbing and street trees. The Trinity Valley Stormwater Upgrade Project, which comprises of four individual phases, is one component of the overall Stormwater Drainage Program.

In recognition of the importance of the Trinity Valley Stormwater Upgrade Project the Federal Government, through the Preparing Australian Communities Local Stream Program, is contributing approximately \$9.9m, to assist the Council with the construction and project management costs of delivering all four phases of the Trinity Valley Stormwater Upgrade Project. In order to meet the requirements of the Federal Government's grant, all four phases of the Trinity Valley Project need to be completed by May 2025.

The purpose of the Federal Government's Preparing Australian Communities Local Stream Program is to target local projects across the nation, with a focus on improving resilience against natural disasters, such as floods.

Each of the four phases (Phase 1 through to Phase 4) of the Trinity Valley Stormwater Upgrade Project will provide a flood risk reduction benefit as a standalone project, with maximum benefit to flood risk reduction occurring at the completion of all four phases. In order to maximise the flood risk protection a Detention Basin needs to be constructed in St Morris Reserve.

The Detention Basin in St Morris Reserve will take the form of an open basin, which will require excavation and grading of the Reserve. The Council's decision to construct an open

Detention Basin at St Morris Reserve has created the opportunity for the Council to renew and upgrade all of the open space and recreational assets within St Morris Reserve.

While the Detention Basin, which will help to manage stormwater and flooding risk, is not the subject of consultation, it will be the foundation for delivering better outcomes for residents by providing the opportunity for an improved playground, new recreational facilities, and new vegetation and trees throughout the Reserve.

The purpose of this draft Concept Plan is to illustrate the opportunities available for St Morris Reserve and to seek the community's views on the proposed upgrades and the recreational elements that the community would like to see included in St Morris Reserve.



Community consultation & feedback



Existing St Morris Reserve



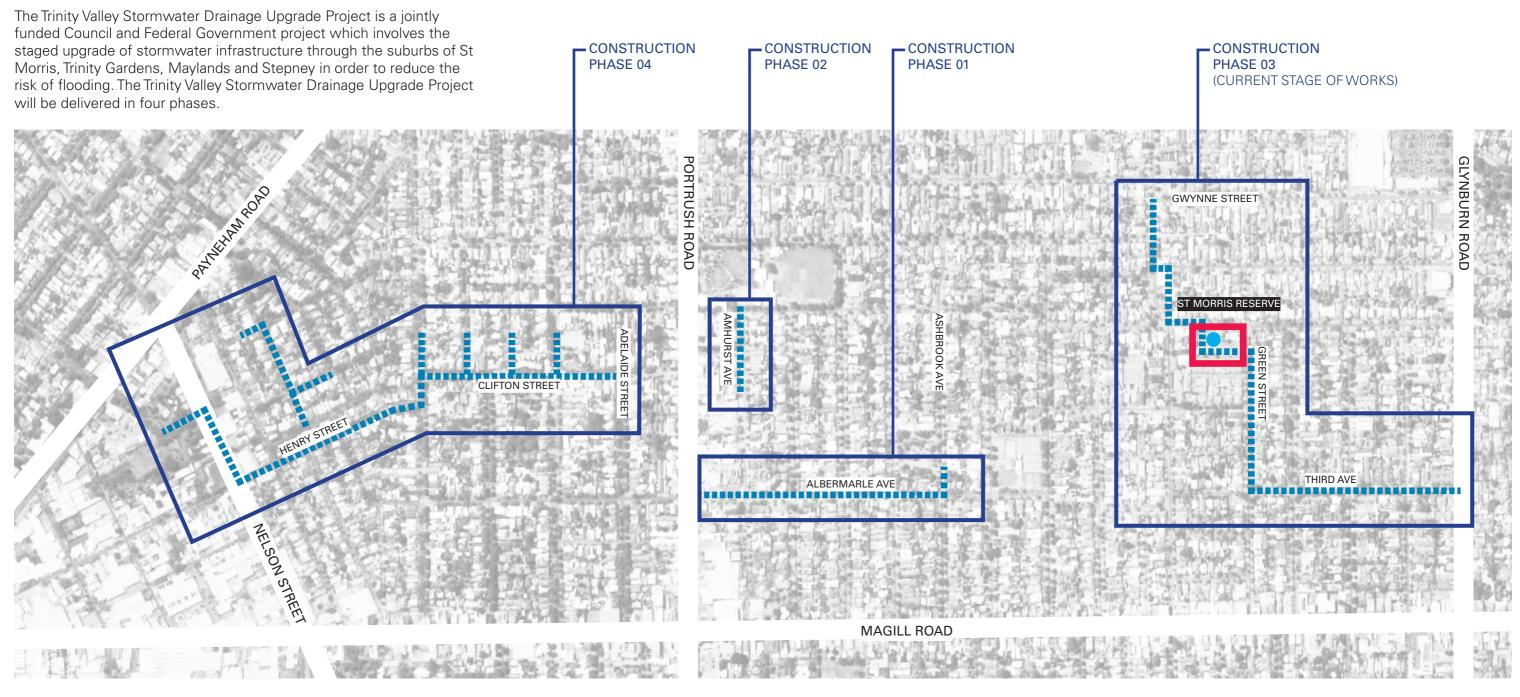
Stormwater infrastructure upgrades



New facilities in St Morris Reserve

## TRINITY VALLEY STORMWATER UPGRADES

## LOCATION MAP & STAGING



#### Stormwater infrastructure upgrades

St Morris Reserve

Detention basin location

#### Phase 1

Overland flow interception and detention storage within Albermarle Avenue, Trinity Gardens. Scheduled to be delivered in 2023-2024.

#### Phase 2

Overland flow interception and detention storage within Jones Avenue and associated pipework along Amhurst Avenue, Trinity Gardens. Scheduled to be delivered in 2023-2024.

#### Phase 3

Overland flow interception and detention storage (ie Detention Basin) within St Morris Reserve, St Morris. Scheduled to be delivered in 2023-2024.

#### Phase 4

Overland flow interception and trunk drainage capacity upgrades within the suburbs of Stepney and Maylands. Scheduled to be delivered in 2024-2025.

## TRINITY VALLEY STORMWATER UPGRADES

### ROLE OF ST MORRIS RESERVE



#### **Detention Basin Works**

The St Morris Reserve detention basin is designed to ensure that stormwater is captured and overland flow is diverted from entering the Council from Glynburn Road up to the 1% Annual Exceedance Probability (AEP) rainfall event (i.e. a rainfall event that occurs on average once every 100 years).

Stormwater will be transferred to the open detention basin at St Morris Reserve by the installation of a new 900mm pipe running along Glynburn Road and Third Avenue between the existing open drainage channel on the eastern side of Glynburn Road and Williams Avenue, St Morris and a new 750mm pipe along Green Street, St Morris between Third Avenue, St Morris and the detention basin. A new 450mm pipe will discharge stormwater from the detention basin to the existing drainage along Gage Street, St Morris.

The grassed area of the St Morris Reserve will be fenced off during the construction of the Detention Basin, which is expected to take approximately three (3) months to complete. The playground area will remain open and accessible during the construction period of the Detention Basin. Following completion of the Detention Basin, the construction of the playground together with all of the other recreation elements will commence.

#### Upgrade of Facilities

One of the benefits of an open Detention Basin is that different elements within the Reserve such as the playground, landscaping and the introduction of water sensitive urban design can be incorporated into the overall design.

The current playground at St Morris Reserve is nearing its end of life and therefore this project presents an ideal opportunity for the Council to consider the replacement of the equipment as part of the Project.

The playground at St Morris Reserve is classified as a Neighbourhood Level Playground, which indicates that the play equipment should be good quality and could include equipment for different age groups. However, should comprise of predominately standard rather than unique equipment and surrounds, and cater for the needs of the local neighbourhood.

The elements that will be included in the final Concept Plan will be determined following the consultation with the community. The role of this draft Concept Plan is to provide a range of recreational and open space options to assist the community in understanding the future vision for the Reserve and to provide the community with a foundation in which to provide comment.

Stormwater infrastructure upgrades

St Morris Reserve

Detention basin location

## ST MORRIS RESERVE

## **EXISTING SITE**

- 1 Play
- 2 Basketball court
- 3 Bin & water fountain
- 4 Irrigated lawn
- 5 Perimeter fencing
- Project scope





CONCEPT REPORT

## ST MORRIS RESERVE

## **EXISTING SITE**





View 01: Open space and existing playground beyond (facing north-east)

View 02: Existing playground (facing north-east)





CONCEPT REPORT

View 03: View of basketball ring and playground beyond (facing east)

View 04: View of Seventh Avenue and playground (facing east)

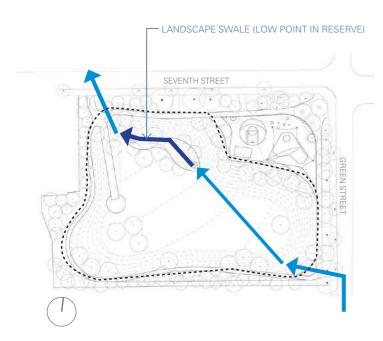
# ROLE OF THE DETENTION BASIN

The diagrams below show potential flood levels in St Morris Reserve, once the new stormwater infrastructure upgrades are implemented. Flood levels are shown at:

- 20% probability of flooding in a given year
- 5% probability of flooding in a given year
- 1% probability of flooding in a given year

By way of example, during a 1% probability event where it rains for 180 minutes, the basin will take approximately 3 hours to fill and the detention basin is expected to hold water for approximately 7-8 hours after the end of the rain event.

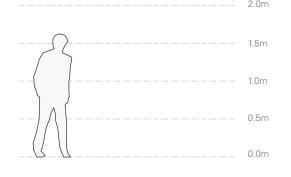
Note: the detention basin (levels & grading) is not subject to community consultation.



#### Proposed stormwater upgrades

New stormwater pipe
New landscape swale
Extent of basin

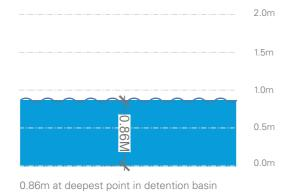
Extent of flooding

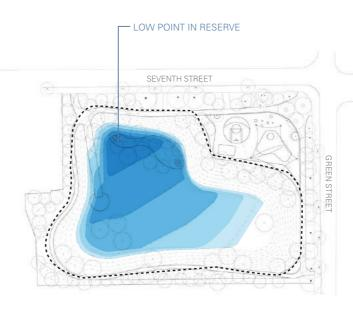




#### 20% probability of flooding


Max depth: 0.86m (at deepest point in detention basin)

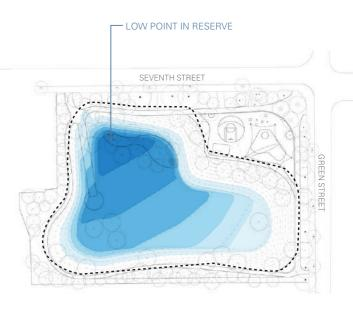




#### 5% probability of flooding

Max depth: 0.98m (at deepest point in detention basin)

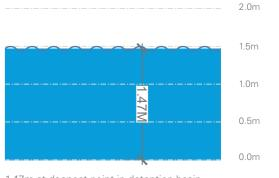




#### 1% probability of flooding

Max depth: 1.47m

(at deepest point in detention basin)



1.47m at deepest point in detention basin

## **CONCEPT PLAN**



Upgraded playground Entry statement 3 Basketball court Possible shelter / toilet 5 Graded lawn 6 Path 7 Lawn / detention basin Garden beds / landscaping 9 Stormwater outlet/inlet Boundary fencing Playground fence Landscaped WSUD swale

Maintenance access path



Steps

New tree



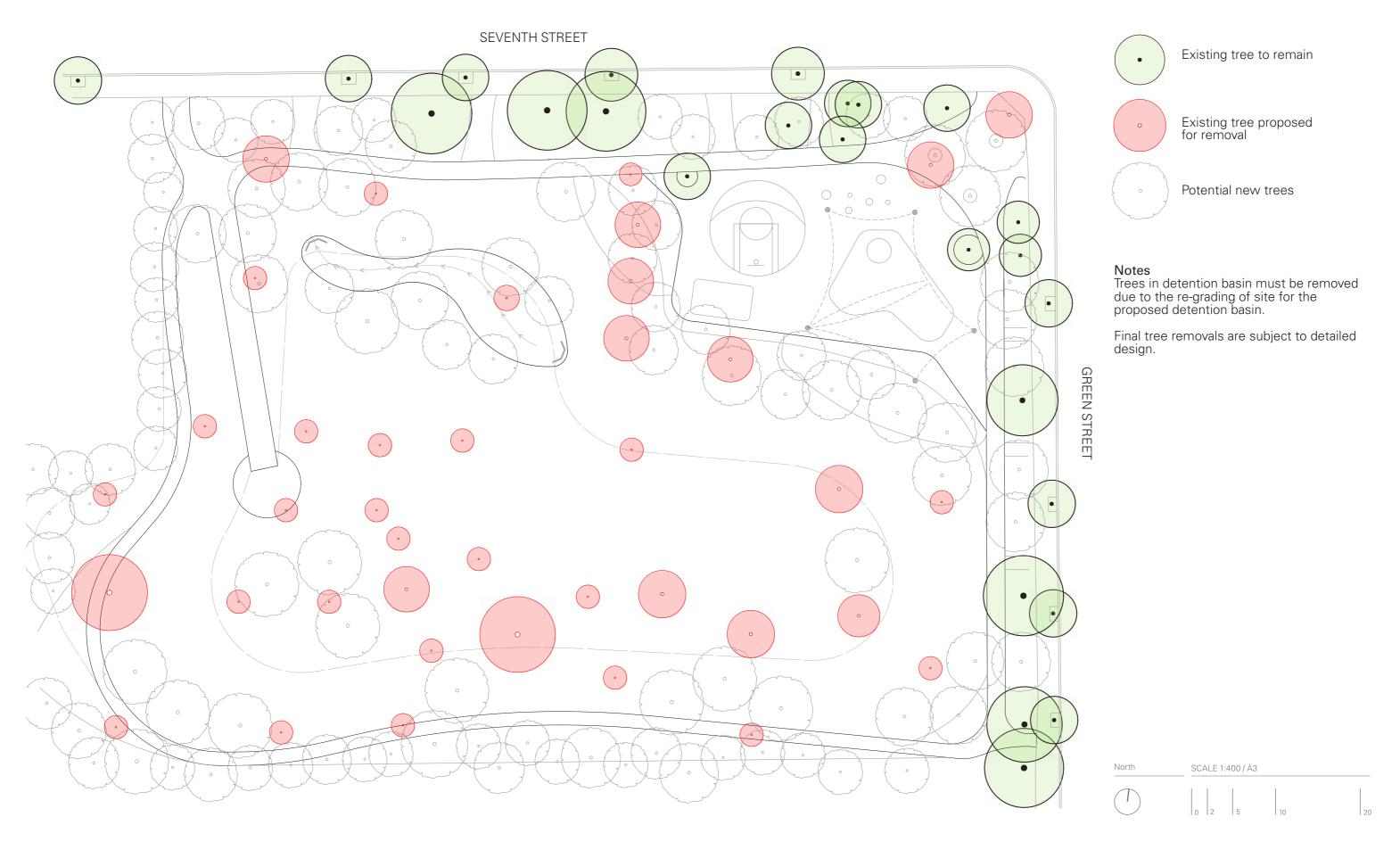
Existing tree

The location of the detention basin and path are fixed.

The elements within the basin, the playground, planting, trees, materials and other elements are subject to community consultation.

North SCALE 1:400 / A3

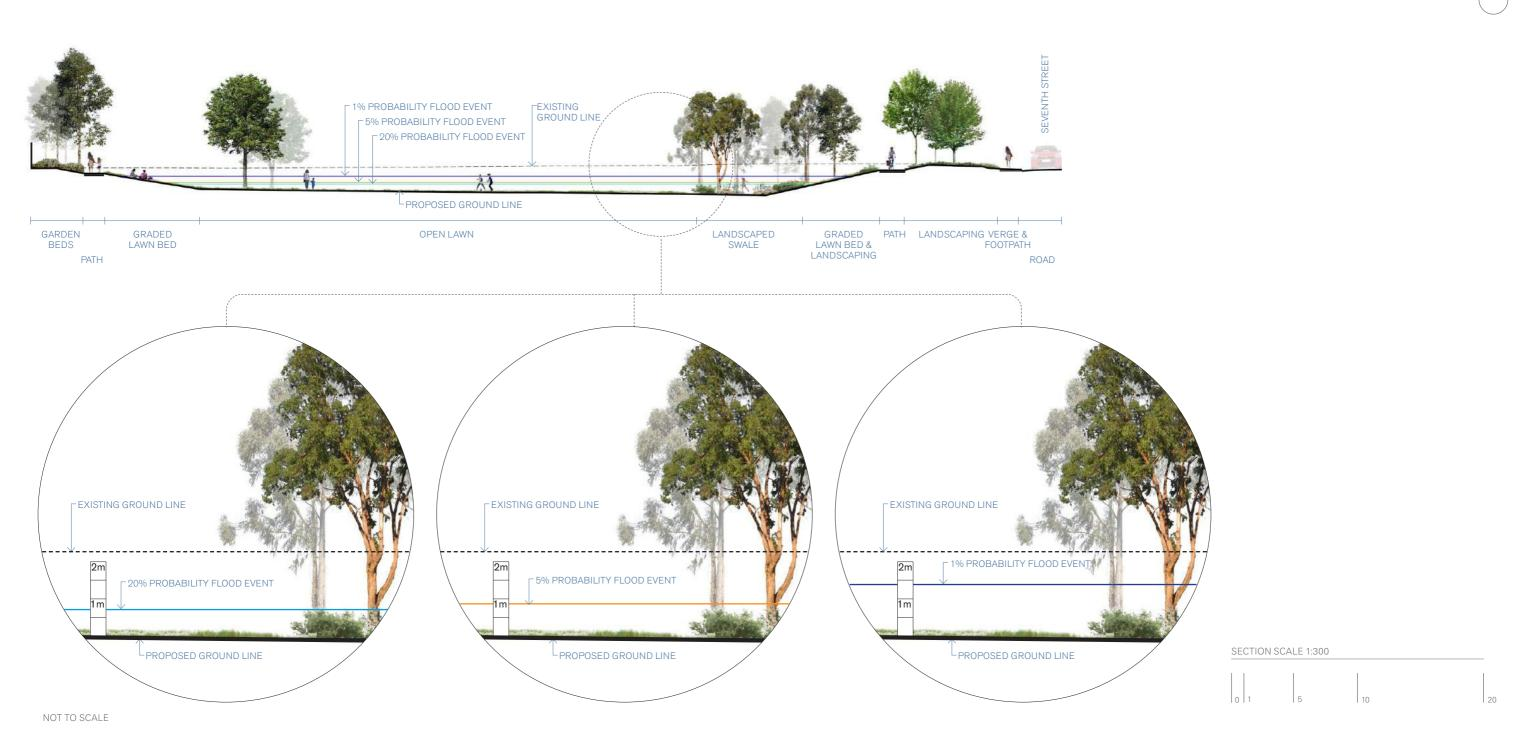
## **TREES**



## CROSS SECTIONS

# SEVENTH STREET GREEN STREET

#### SECTION AA

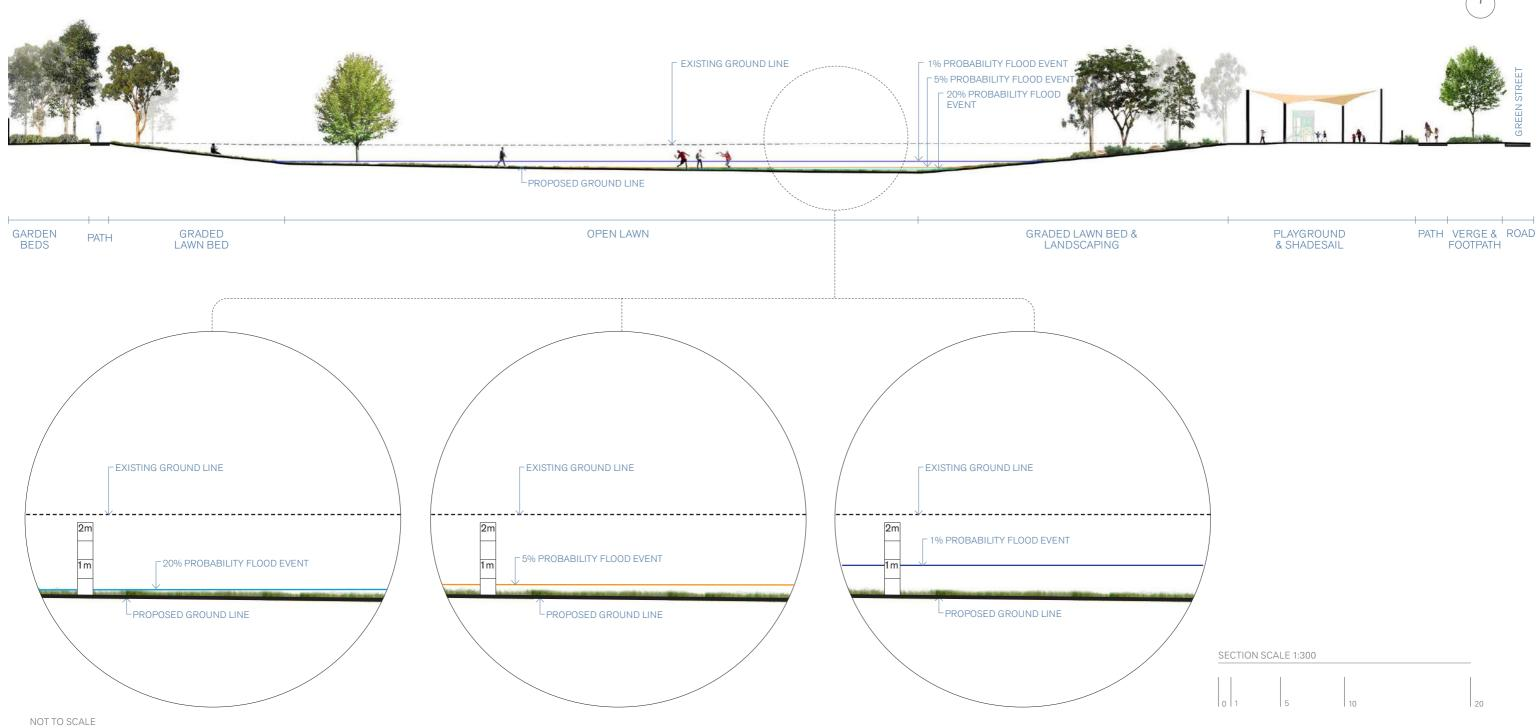


CONCEPT REPORT

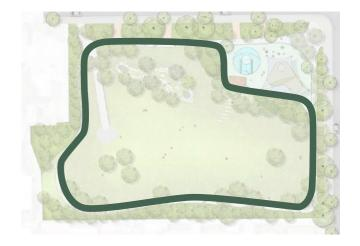
## CROSS SECTIONS



#### SECTION BB



# **OPEN SPACE**POSSIBLE IDEAS



















## **PLAY & RECREATION**

## POSSIBLE IDEAS











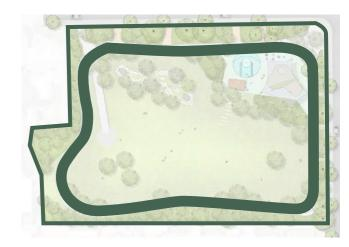








# PATH & EDGES POSSIBLE IDEAS











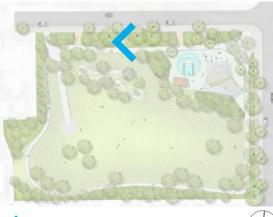









## VIEW 01 EXISTING







VIEW 01
ARTIST IMPRESSION (CONCEPT ONLY)



## VIEW 02 EXISTING



Viewshed



VIEW 02 ARTIST IMPRESSION (CONCEPT ONLY)



